2022-2023 Digital Scholarship Fellows

Mallory Fitzpatrick, Alexis White, and Kari Fossum with Alice McGrath

Presenters

Mallory Fitzpatrick (Classics)
Storymaps: Detailing Images in a Digital Space
Alexis White (History of Art):
HTML for Organizing and Presenting Research
Kari Fossum (Classical & Near Eastern
Archaeology):
Mapping Money and Movement

Digital Scholarship Graduate Fellows

- Learn more at digitalscholarship.blogs.brynmawr.edu/dsgf
 - Syllabus: github.com/digbmc/dsgf-22-23
 - DS Office hours: Thursdays 12-2 in DMCL
 - Communities of learning



1. Storymaps: Detailing Images in a Digital Space

Mallory Fitzpatrick

What is a storymap?

Developed by Knight Lab at Northwestern University Can be used for locational maps, timelines, and images

Can include multiple forms of media (text, audio, video)

Examples



How the Islamic State is Carving out a **New Country**

Yanukovych on the



Hockey, Hip-hop,

and Other Green Line Highlights



City Journal

From 0-89 Million Pounds - The Most Expensive Transfers in Football History



Georgia Humanities

Southern Literary



THE TIMES

THE NEWBERRY Midwest Time

Machine



knight lab Game of Thrones: Arya's Journey



knight lab

Hieronymus Bosch: Garden of Earthly Deliahts

How does it work?

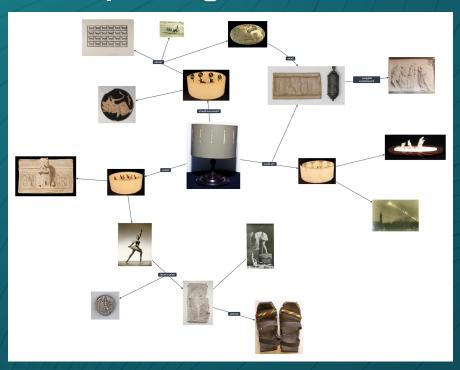
Export a [large] image as tiles

Host your image on a web server

Github

Create a gigapixel map

My Images





Demos

Kinesis:

https://uploads.knightlab.com/storymapjs/124092d52edd3c6 77352a1fbf731b197/kinesis-mind-map/index.html

Niobe (storymaps):

https://uploads.knightlab.com/storymapjs/124092d52edd3c6 77352a1fbf731b197/niobe/index.html

Niobe (exhibit.so):

https://www.exhibit.so/exhibits/101ND8iiAZxNaCtJ02PW

Different Platforms

```
Storymaps
                                       exhibit.so
    Pros:
                                            Pros:
         Greater image
                                                Cleaner presentation
         availability
                                                Easier to make and
         More exactly detailed
                                                manipulate
         pinpoints
                                            Cons:
                                                Only works with IIIF
    Cons:
         Designed more for
                                                images
                                                Not as much freedom of
         maps
         Doesn't adjust well
                                                navigation for individual
         between different
                                                viewers
         monitors
```

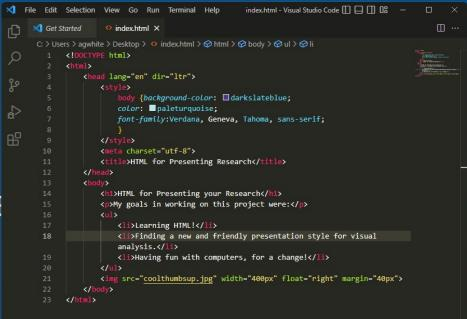
Looking Forward

Image annotation in real time?
More fluid motion?
Working with 3D objects



2. HTML for Organizing and Presenting Research

Alexis White



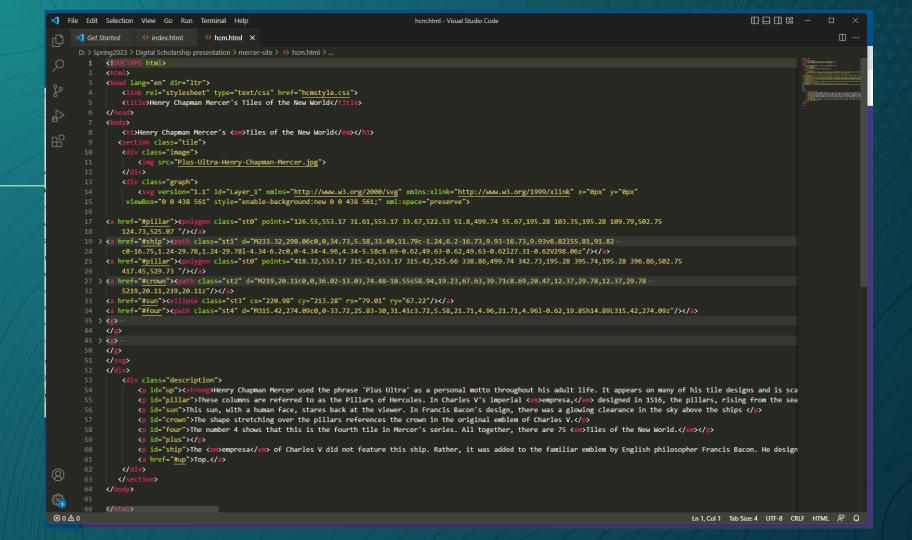


HTML for Presenting your Research

My goals in working on this project were:

- Learning HTML!
- Finding a new and friendly presentation style for visual analysis.
- Having fun with computers, for a change!



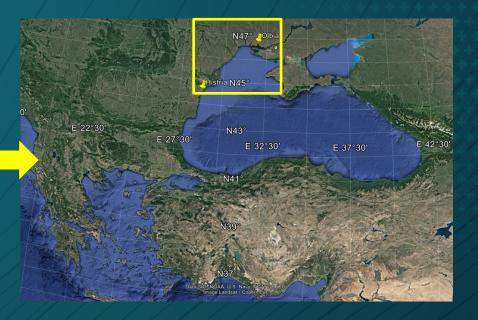





3. Mapping Money and Movement

Kari Fossum



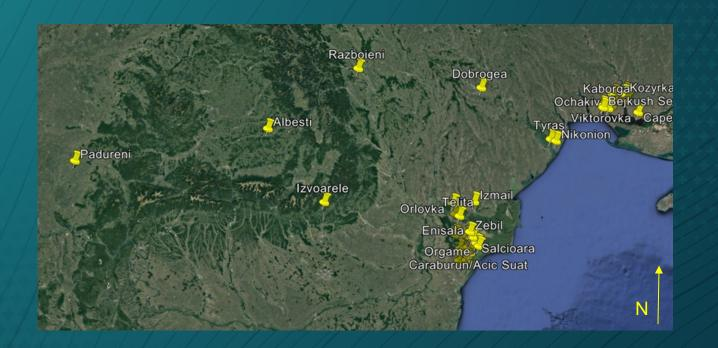


Ivchanko 2021, 82 (Fig. 1)





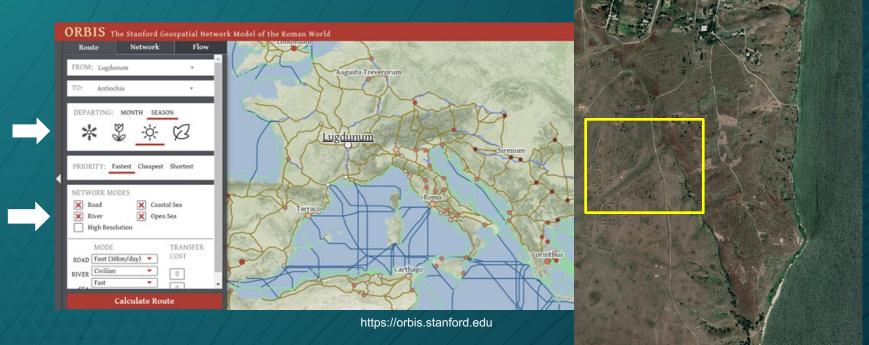




Staraya Bogdanovka



Up Next...ORBIS for the Archaic Northwestern Pontic Region?





Thank you!

Questions?

Email amcgrath1@brynmawr.edu

Links and Resources

Storymaps JS: https://storymap.knightlab.com/
Creating a gigapixel
map: https://storymap.knightlab.com/gigapixel/

Exhibit.so: https://www.exhibit.so/

Learning HTML: http://www.w3schools.com

Python: http://www.python.org